

# **COMMISSIONERS**

# **Essex County**

Hon. Edwin E. Smith, Jr. Hon. John C. Magruder Ms. Sarah Pope

# Town of Tappahannock

Hon. Katherine B. Carlton

# **Gloucester County**

Hon. Ashley C. Chriscoe (Chairman) Hon. Michael W. Hedrick Dr. William G. Reay

# **King and Queen County**

Hon. Sherrin C. Alsop Hon. R. F. Bailey Ms. Vivian Seay

# **King William County**

Hon. Edwin H. Moren, Jr. Hon. Travis J. Moskalski (Vice-Chairman) Mr. Otto O. Williams Mr. Percy C. Ashcraft

# **Town of West Point**

Hon. James M. Pruett Mr. John B. Edwards, Jr.

# **Mathews County**

Hon. Melissa Mason Hon. David Jones Mr. Harry Meeks Ms. Ramona Wilson

# **Middlesex County**

Hon. Wayne H. Jessie, Sr. (Treasurer) Hon. Reggie Williams, Sr. Ms. Kendall Webre

# Town of Urbanna

Hon. Dr. William T. Goldsmith

## Secretary/Director

Mr. Lewis L. Lawrence, III

# **VDH-D2PI SWAP**

Low Income Qualified Residential Septic Repair/Replacement, Well Replacement, Abandonments, Sewer Connections, and Public Water Connections

# **Contractors:**

The Middle Peninsula Planning District Commission Septic and Well Assistance Program is soliciting bids for the attached project. Projects are supported by a grant program funded by the Virginia Department Health (VDH) and administered by the Middle Peninsula Planning District Commission (MPPDC) Septic and Well Assistance Program.

Grant funds will be utilized to fund 100% of the approved amount. The attached project has already been qualified for grant funding and the next phase is to solicit bids from contractors.

Attached you will find an itemized bid sheet breaking out certain costs and acknowledgments that need to be captured, a scope of work, and existing permits. Awarded projects are to be completed in a timely manner. All work must be completed before the expiration of permits. Work is done for the MPPDC SWAP Program, who disperses payment. You will receive a Notice to Proceed if you are awarded the project.

The grant has a hard deadline, to be reimbursed by this program all work, associated paperwork, invoices, and receipts must be dated prior to and received by the MPPDC SWAP Program Manager no later than June 30<sup>th</sup>, 2024.

For additional information or assistance, please contact Taylor Ovide, Coastal Resilience Planner at (804) 758-2311 or tovide@mppdc.com.

# Onsite Sewage System Evaluation and Design Project (2022-ER-100S) Address: 4545 Buckley Halle Rd, Cobbs Creek, VA 23035

Cost for Line Item #1 (include total cost for items A-L) These are known factors. Vendors must invoice for actual cost incurred as described in the attached scope of work and permits.

Total	
	Line 1 Total Bid Cost
<b>Line Item # 1</b> ; The contractor shall furnish all labor, supervision, equipment, tools, parts, supplies and materials, as necessary, to perform the services as described in the scope of work:	\$
Itemized Include	ed in Line 1:
	Itemized Bid Cost
<b>A)</b> Conduct onsite sewage system site evaluations and submit onsite sewage system designs pursuant to all applicable laws and regulations:	\$
<b>B</b> ) Costs of Septic Pump-out by a licensed sewage hauler to appropriatly evaluate the system (prior to all site and soil evaluations):	\$
<b>C</b> ) Provide or subcontract with a licensed Surveyor and mark the boundries for all subject properties(this is only required if you find the attached survey inadequate):	\$
<b>D</b> ) Obtain an onsite sewage system repair permit for each of the subject properties from the applicable local health department (no LHD fee for the repair permit):	
Additional Itemized Costs N	NOT Included In Line 1:
Additional costs not included in line item 1:	\$
Signature:days	_ Date
The following are required. Please initial in agreement perform these tasks are in	
	Initial on the lines below;
I) Bidders shall comply with all requirements of DPOR for contracting and executing the contract with the MPPDC.	
Must submit invoice to tovide@mppdc.com once Local Health Department has issued the Repair Permit.:	

Project #: 2022-ER-100S Project Title: SWAP

Scope of Work – Onsite Sewage System Evaluation and Designs

The contractor shall furnish all labor, supervision, equipment, tools, parts, supplies and materials, as necessary, to perform the services as described herein:

- A) Conduct onsite sewage system site evaluations and submit onsite sewage system designs pursuant to the Sewage Handling and Disposal Regulations (12VAC5-610-10 et. seq., the Regulations) and the Regulations for Alternative Onsite Sewage Systems (12VAC5-613-10 et. seq., the AOSS Regulations), and all other applicable state and local laws, regulations and ordinances for repair of existing onsite sewage systems. Site evaluations and design shall be submitted to the applicable local health department for the following properties:
  - 4545 Buckley Hall Rd, Cobbs Creek, VA 23035 (2022-ER-100S)

Site evaluations and designs shall include property marking of all utilities, and review of all relevant records for neighboring parcels. Designs shall fully comply with the Regulations and AOSS Regulations; designs cannot rely upon the issuance of treatment or pressure dosing waivers for permitting.

- B) Prior to all site and soil evaluations, the contractor shall have the contents of the existing septic tank serving the subject properties pumped by a properly licensed sewer hauler to allow for a complete malfunction assessment.
- C) Provide or subcontract with a licensed surveyor to survey and mark the boundaries for all subject properties. Partial property boundary surveys of only the boundary closest to the proposed repair site are allowable for properties greater than 3 acres in size.
- D) Obtain an onsite sewage system repair permit for each of the subject properties from the applicable local health department. Please note that all homeowners have already been determined to be fiscally eligible for a permit fee waiver so there will not be a cost associated with acquiring the repair permit.
- E) Comply with all requirements of the Department of Professional and Occupational Regulations (DPOR) for contracting and executing the contract with the Virginia Department of Health. Must provide a copy of a Master Alternative Onsite Soil Evaluator license from DPOR.

Optional site visit: Available upon request.

# **Additional questions:**

Contact Taylor Ovide via email: tovide@mppdc.com or phone at 804-758-2311



# THREE RIVERS HEALTH DISTRICT P.O. BOX 415 SALUDA, VIRGINIA 23149

June 22, 2023

Clay A. Walker, Jr. 4545 Buckley Hall Rd. Cobbs Creek, VA 23035

Certified Mail 7021 0350 0002 0034 3888

RE: Tax Map: 5-8-A; Mathews County

HDID: 157-22-0065; EHD ID: 115-STS-98880

Physical Address: 4545 Buckley Hall Rd, Cobbs Creek, VA

Dear Mr. Walker:

This letter is to inform you that the Mathews County Health Department has evaluated your application for a sewage disposal system permit filed on May 16, 2022.

Unfortunately, we are not able to issue a Construction Permit at this time.

The reason for denial is:

Insufficient depth of suitable soil to the seasonal water table for the design of a conventional onsite sewage system. Soils indicate the need for an Alternative Onsite Sewage System (AOSS) requiring design by an Onsite Soils Evaluator or Professional Engineer (OSE or PE).

This decision is based on the information filed with your application. Site and soil evaluations were made in accordance with the Sewage Handling and Disposal Regulations, the Private Well Regulations, the Alternative Onsite Sewage System Regulations, as well as current agency policy.

In accordance with 12 VAC 5-610-230 of the Sewage Handling and Disposal Regulations you have the right to appeal this decision. Your written request for appeal must be received within thirty (30) days from the date you receive this letter. Please include any facts or other data that would support your appeal.

It is also acceptable to re-apply within 90 days of receipt of this letter without paying a second state fee. After 90 days, a new application fee will be required. When denied for any reason, re-application without a state fee within 90 days may include any change up to and including a new site. Please be certain that the re-application documents are complete and follow all applicable regulations and policies to avoid another denial.

Tax Map: 5-8-A Page 2 of 2

HDID: 157-22-0065; EHDID: 115-STS-98880

This denial, along with the soil evaluations that were conducted are being provided to the SWAP program so that it can be determined if funds are available for design, permitting, and construction of a repair sewage disposal system through that program. Your application was submitted during Phase I of the program, when design work was not yet possible. Hopefully this program will be able to assist you.

If you have any questions or if this office may be of further service, please let us know.

Sincerely,

Patricia M. Duttry

Environmental Health Supervisor



# THREE RIVERS HEALTH DISTRICT P.O. BOX 415 SALUDA, VIRGINIA 23149

June 22, 2023

Clay A. Walker, Jr. 4545 Buckley Hall Rd. Cobbs Creek, VA 23035

Certified Mail 7021 0350 0002 0034 3888

RE: Tax Map: 5-8-A; Mathews County

HDID: 157-22-0065; EHD ID: 115-STS-98880

Physical Address: 4545 Buckley Hall Rd, Cobbs Creek, VA

Dear Mr. Walker:

This letter is to inform you that the Mathews County Health Department has evaluated your application for a sewage disposal system permit filed on May 16, 2022.

Unfortunately, we are not able to issue a Construction Permit at this time.

The reason for denial is:

Insufficient depth of suitable soil to the seasonal water table for the design of a conventional onsite sewage system. Soils indicate the need for an Alternative Onsite Sewage System (AOSS) requiring design by an Onsite Soils Evaluator or Professional Engineer (OSE or PE).

This decision is based on the information filed with your application. Site and soil evaluations were made in accordance with the Sewage Handling and Disposal Regulations, the Private Well Regulations, the Alternative Onsite Sewage System Regulations, as well as current agency policy.

In accordance with 12 VAC 5-610-230 of the Sewage Handling and Disposal Regulations you have the right to appeal this decision. Your written request for appeal must be received within thirty (30) days from the date you receive this letter. Please include any facts or other data that would support your appeal.

It is also acceptable to re-apply within 90 days of receipt of this letter without paying a second state fee. After 90 days, a new application fee will be required. When denied for any reason, re-application without a state fee within 90 days may include any change up to and including a new site. Please be certain that the re-application documents are complete and follow all applicable regulations and policies to avoid another denial.

Tax Map: 5-8-A Page 2 of 2

HDID: 157-22-0065; EHDID: 115-STS-98880

This denial, along with the soil evaluations that were conducted are being provided to the SWAP program so that it can be determined if funds are available for design, permitting, and construction of a repair sewage disposal system through that program. Your application was submitted during Phase I of the program, when design work was not yet possible. Hopefully this program will be able to assist you.

If you have any questions or if this office may be of further service, please let us know.

Sincerely,

Patricia M. Duttry

Environmental Health Supervisor



THREE RIVERS HEALTH DISTRICT P.O. BOX 415 SALUDA, VIRGINIA 23149

June 22, 2023

Clay A. Walker, Jr. 4545 Buckley Hall Rd. Cobbs Creek, VA 23035

Certified Mail 7021 0350 0002 0034 3888

RE: Tax Map: 5-8-A; Mathews County

HDID: 157-22-0065; EHD ID: 115-STS-98880

Physical Address: 4545 Buckley Hall Rd, Cobbs Creek, VA

Dear Mr. Walker:

This letter is to inform you that the Mathews County Health Department has evaluated your application for a sewage disposal system permit filed on May 16, 2022.

Unfortunately, we are not able to issue a Construction Permit at this time.

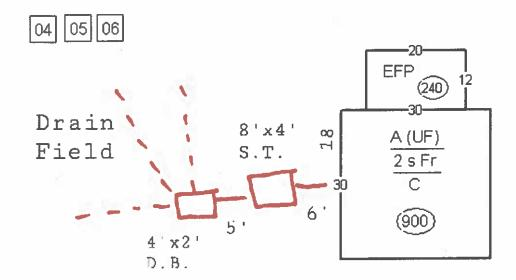
The reason for denial is:

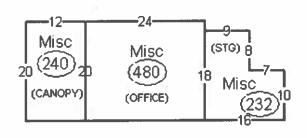
Insufficient depth of suitable soil to the seasonal water table for the design of a conventional onsite sewage system. Soils indicate the need for an Alternative Onsite Sewage System (AOSS) requiring design by an Onsite Soils Evaluator or Professional Engineer (OSE or PE).


This decision is based on the information filed with your application. Site and soil evaluations were made in accordance with the Sewage Handling and Disposal Regulations, the Private Well Regulations, the Alternative Onsite Sewage System Regulations, as well as current agency policy.

In accordance with 12 VAC 5-610-230 of the Sewage Handling and Disposal Regulations you have the right to appeal this decision. Your written request for appeal must be received within **thirty (30) days** from the date you receive this letter. Please include any facts or other data that would support your appeal.

It is also acceptable to re-apply within 90 days of receipt of this letter without paying a second state fee. After 90 days, a new application fee will be required. When denied for any reason, re-application without a state fee within 90 days may include any change up to and including a new site. Please be certain that the re-application documents are complete and follow all applicable regulations and policies to avoid another denial.







# Soil Evaluation Form

PAGE \_\_\_\_

Commonwealth of Virginia Department of Health

Health Department

Identification Number /57-27-0065
Tax Map Number 5-8-A

	General Inform	nation	
Date 07/01/2022		MATHEWS	
Applicant CLAY A	. WALKER JR.	Telephone No	
Address 4545 B	UCKLEY HALL ROAD	, COBBS CREEK	VA 23035
	Address		
Location			
Subdivision	Block/Section	Lot	
	Soil Information S	ournmary	
1 Position in landscape satis	factory Yes 78 No 🗆 Describ	BROAD FLAT	
2"Slope 0 5 %			
	stuate May Min	None	
3. Depth to rock/impervious	strata Max Min	None J	25 18
4. Depth to seasonal water ta	ible (gray mottling or gray color) No	Yes Z4 inches	)
	Yes 🗆 range in inche		
6. Soil percolation rate estima	ated Yes Texture group No Estimated rate	III III IV	
7. Percolation test performed	Yes  Number of percolation No  Depth of percolation to		
	Average percelation r	ate	1/.
Name and title of evaluation	Fric Thomas Carter	Vicoman Tatricia	Juttiny, MAOSE
Signature: Tally	in al Thule		0
Pagain	Department	Use	
C Site Approved: Drainfi	eld to be placed at depth at site	designated on permit.	
	TL-3 Disint	edian Neduction	
Site Disapproved:	or TL-2 @ 0	erdian, Wreduction "or Above grade, I ked	etton
Reasons for rejection:	subject to flooding or periodic satura		
	uitable soil over hard rock.	30011	
	uitable soil to seasonal water table.		
4. Rates of absorption to	oo slow.		
	ceptable soil for required drainfield, a	and/or Reserve Area	
6. Proposed system too			
7. Other Specify			

Date of Evaluation 27	01/	2022
-----------------------	-----	------

# Profile Description SOIL EVALUATION REPORT

Health Department Identification No. 157 - 22 - 0065

Page	of	
- MUIN	- Ui	

Where the local health department conducts the soil evaluation the location of profile holes may be shown on the schematic drawing on the construction permit or the sketch submitted with the application. If soil evaluations are conducted by a private soil scientist, location of profile holes and sketch of the area investigated including all structural features i.e., sewage disposal systems, wells, etc., within 100 feet of site (See section 4) and reserve site shall be shown on the reverse side of this page or prepared on a separate page and attached to this form.

Hole #	Horizon	Depth (Inches)	Description of, color, texture, etc.	Texture Group
I		4-6	2.5Y 4/Z	SLT
		6-12	2.54 4/2 FE CONCRETION	SCL T
			(/OTR 3/4)	
		12-18	2.57 4/1	SCL TL
		18-24	Z-6Y 5/4 5/3	\$L #
-		2A-30	2.57 5/A 10YR 7/8 DIFFUSE	بير بار
		30-36	2.57 4/4 2.57 7/6	SL TL
		-00-0	10 YR 6/8	
-		36-42	7.5 Y 6/8 2.5 Y 4/Z	3L IL
			10YR 6/8	
		42-48	10 YR 5/8 MATRIX	
			TYR 6/8 FE MOTTHES	5L.7L
11.		4-6	2.5Y 4/2	SL I
4-		6-12	2.57 4/2 2.57 4/3	54 77
-		6-1-	(Fe CONCRETION) 7.5 YR 3/4 2.5 Y 3/1 2.5 Y 3/1	
			7.5 YR 3/4	
		12-18	2.5 Y 3/1	54 IL
		18 - 22	2.5 Y 3/1	4/ 7
		22.26	2.57 6/1 5/1	CL II
-		30-36	2.64 6/6	
		30.36		
			2 57 5/4	SLIL
		6-12	2.57 5/4 2.57 A/3 7.54R 4/6 FE	SL II
		12-18	2 54 A/2 2 5 4 5/3	SCL IL
-		18 - 24	2.5Y 5/2 2.5Y 6/4	SCL IL
		24 - 30	2.57 A/3 7.57 5/3 2.57 A/3 2.57 5/3 2.57 5/2 2.57 6/4 m, 2.57 3/2 2.57 5/6 Fe	
			10 YR 6/8	SCL I
		30-36	10 YR 5/8 10 YR 6/8	
			(HEATY CLAY)	
-				

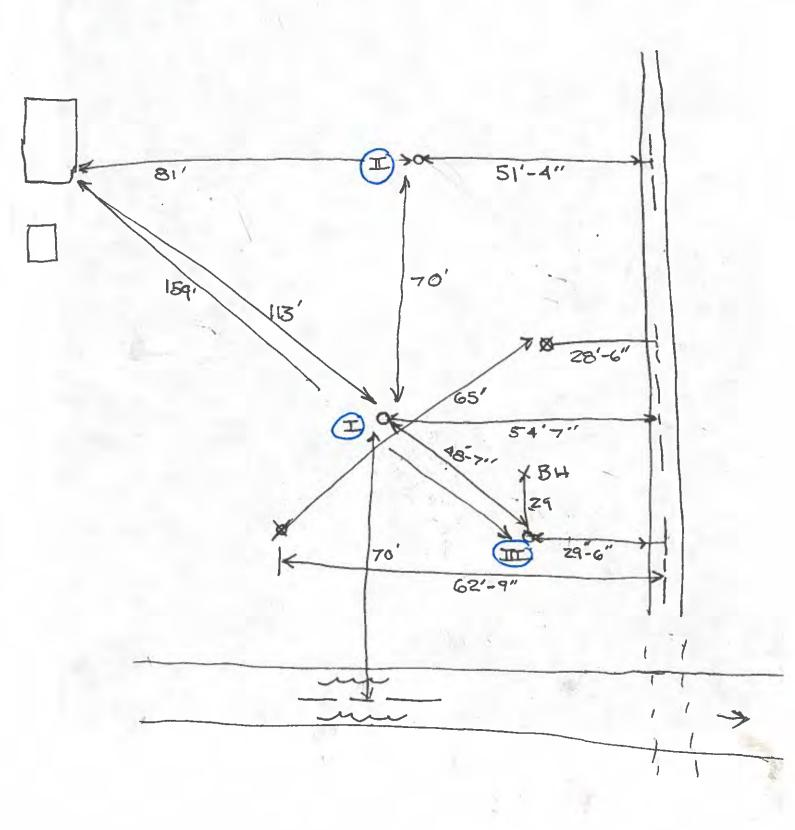
Eva	luation		Profile Description SOIL EVALUATION REPORT	Health Department Identification No	
				Page .	of
ind sk 4) ar	n permit or the si	ketch submitted with the a investigated including a shall be shown on the rev	evaluation the location of profile holes ma application. If soil evaluations are conduct ill structural features i.e., sewage disposals erse side of this page or prepared on a se ction permit	ed by a private soil scientis systems, wells, etc., within 1	t, location of profile 00 feet of site (See o this form
#	Horizon	Depth (Inches)	Description of, color,	texture, etc.	Texture Group
**	AP	4-6	7 4Y 4/2		Sond Loam (2
	G+	6-12	2.54 4/2 , 100 conce	etion LOYR 3/4)	2 ( how to San Q
	B+	12-18	2.5YE 471		The San Cache
-	B/C	18-24	7.5/6 7/4 5	3	77
-		30-36	254 248 345 1040 31 254 414 254 416 10	M GIR	11 SL 11 SL
		36-92	7546/8 3544/34 10	1R616	7 34
		42-48	1048 518 (mister) 7 77	R 6/8(190)	II Santylon
	4-			1000	
	Ap	4-6-2	1.544/2		HSL Joan
	B+	4-6	7.5 ¥ 4/3 CIRCH	CONCRETION	#CL
+		6-14	7.5 YR 3/4	CONCISETOR	Sant y C les (com
		18-22	2.54 3/1		
		28-28	2.54 G/1 5/1		Clarken
		26.30	7.54 G/G	The Tay Town	Clarloun
-		30-35	3.5 Still heavy		
-	A	0-6	Top head, possibly Co	mora de O	
	Ap	U-V	100 420 1 103 1104 C		
	Ap	0.6	2.575/4		Sandy loam 2
	84	6412	2,54413, 7,54R 416(1)	(m)	Souly Clay loan
		12 7824 18	Z.5Y 4/3		504
		18-24	2.57 5/3		56.4
		78-41	7.54 6/4		SGL
		24-30	2.54 3/2		SCL
			7.54 5/G		SCL
		1. 06	234676 2544/2 we	L R MILL	Sondr Clay loture
		30-36	259616 2547/8 un	A CHAR)	Janes Calledon
	AP	0-6	2.548		Samly Cles Was
		6-12	2.5413		more Sandilos
		72-24	2.54[3]	0/0/04-0	more xanvilale
		24-30	2.396/amba), 2.54	6/8 (110v)	Lewis / cam
		30-86	10 YR 5/8		Verson ly I ram
	AP		HEAVY CLAY		
	AP				-
_					1.20
- 1		,			+
-					
			ı		
,e					
arks					

CHS 2018 Revenue 4/8

V-1A

313

07/01/2022 4545 BUCKLEY HALL ROAD BARE APPLICATION THITIAL VIBIT





\$ 5-8-A W NOTHING WERLY ACCURATE IN FILE.

5-A-22 U

5 -A-14 D

5 -8 - B Q

# SANMARY SURVEY PURPOSE ONLY

# **Sewage Disposal System Construction Permit**

PAGE \_\_ OF \_\_\_\_\_

Commonwealth of Virginia Department of Health Health Department	Health Department Identification Number 37-89-237 Map Reference 5-4-2-2
New Repair Expanded Conditional Based on the application for a sewage disposal system 3.13.01, a construction permit is hereby issued to:  Owner For Conditional C	Information  FHA  VA  Case No
Actual or estimated water use 300 EPU / 5	BEDKLOMS
DESIGN	NOTE: INSPECTION RESULTS
Water supply, existing: (describe) // Def P  To be installed: class grouted	Water supply location: Satisfactory yes ☑ no ☐ comments G. W. 2 Received: yes ☐ no ☐ not applicable ☑
Building sewer:  I.D. PVC 40, or equivalent.  Slope 1.25" per 10' (minimum).	Building sewer: yes ☐ no ☐ comments Satisfactory
Septic tank: Capacity	Pretreatment unit: yes ☑ no ☐ comments Satisfactory
Viniet-outlet structure:  PVC 40, 4" tees or equivalent.  □ Other	Inlet-outlet structure: yes ☑ no ☐ comments Satisfactory
Pump and pump station: 55€ P. 5175  No □ Yes ☑ describe and show design.  if yes:	Pump & pump station: yes no comments satisfactory
Gravity mains: 3" or larger I.D., minimum 6" fall per 100', 1500, lb. crush strength or equivalent.  Other 13 SCH TO TORCE	Conveyance method: yes no comments Satisfactory
Distribution box:  Precast concrete with ports.  Other	Distribution box: yes   no □ comments  Satisfactory
Header lines:  Material: 4" I.D. 1500 lb. crush strength plastic or equivalent from distribution box to 2' into absorption trench. Slope 2" minimum.  Other	Header lines: yes ☑ no ☐ comments Satisfactory
Percolation lines: Gravity 4" plastic 1000 lb. per foot bearing load or equivalent, slope 2" 4" (min. max.) per 100'.  ☐ Other	Percolation lines: yes ☑ no ☐ comments Satisfactory
Absorption trenches:  Square ft. required 405: depth from ground surface to bottom of trench 8, aggregate size 100 #50  Trench bottom slope 2-4" 106	Absorption trenches: yes ☑ no ☐ comments Satisfactory R57
center to center spacing, trench width	Date 8-24-59 Inspected and approved by:  Sanitarian

Health Department	12 M C 200
Identification Number	157-89-237

Schematic drawi	ng of sewage	etava lasocaib	m and topogra	ohic features.
	g or oomago	Gioboom, olivia	in cities to bollin	Stud Indianas

PAGE ZOF SZ

Show the lot lines of the building lot and building site, sketch of property showing any topographic features which may impact on the design of the system, all existing and/or proposed structures including sewage disposal systems and wells within 100 feet of sewage disposal system and reserve area. The schematic drawing of the sewage disposal system shall show sewer lines, pretreatment unit, pump station, conveyance system, and subsurface soil absorption system, reserve area, etc. When a nonpublic drinking water supply is to be located on the same lot show all sources of pollution within 100 feet.

The information required above has been drawn on the attached copy of the sketch submitted with the application Attach additional sheets as necessary to illustrate the design.	ation
REPAIR ONLY - POOR SOIL CONDITIONS, LIMITED ARE,	A
CAP + CROWN TO DI	VE.
3-45 LINES SUPERE WATER:	
3-45 LINES TRENCHES 3'WIDE, 9'C-C @ 18"DEEP (6-8" TOPSOIL)	
WELL 18 TO NOT DRIVE OVER DRAIN FIELD SHED TOOK TO FOWE	
11010: 00. 700 0.000	
CALAGE	
EXISTING SYSTEM TO BE ABANDOWED	
EXISTING HEDES	
see	
HOUSE 7506A.	
750 GAU 3	,
O POLE PLANTING ZEDS	þ
O POLE TLANT BEUS	
The sewage disposal system is to be constructed as specified by the permit or attached plans and specifications	<u>.                                     </u>
This sewage disposal system construction permit is null and void if (a) conditions are changed from those shown on the application (b) of tions are changed from those shown on the construction permit.	
No part of any installation shall be assured as used until installation made if accessory and accessed by the local health decay	
No part of any installation shall be covered or used until inspected, corrections made if necessary, and approved, by the local health depart or unless expressly authorized by the local health dept. Any part of any installation which has been covered prior to approval shall be usered, it necessary, upon the direction of the Department.	Incov
Date: 15 / Sepitarian This Construction Permit Valid unt	
Date: Reviewed by:	19
Supervisory Sanitarian	
If FHA or VA financing	
Reviewed by Date Date	
Supervisory SanItarian Regional Sanitarian C.H.S. 2028 Revised 6/84	

# Sewage Disposal System Construction Permit

PAGE \_\_ OF \_\_

Commonwealth of Virginia  Department of Health  Health Department	Health Department Identification Number  Map Reference  157-88  104  5-4-14
3.13.01, a construction permit is hereby issued to:  Owner MENTIL + VA GENMAN  Address BLAKES VA GENMAN	FHA VA Case No.  construction permit filed in accordance with Section  Telephone 725-703]
just part CANNON all Service	/Block Lot
	NOTE: INSPECTION RESULTS
Water supply, existing: (describe)	Water supply location: Satisfactory yes no
To be installed: class grouted	comments G.W.2 Received: yes   no   not applicable
Building sewer:  I.D. PVC 40, or equivalent.  Slope 1.25" per 10' (minimum).	Building sewer: yes ☑ no ☐ comments Satisfactory
Septic tank: Capacity 750 gals. (minimum)	Pretreatment unit: yes ☑ no ☐ comments Satisfactory
inlet-outlet structure: PVC 40, 4" tees or equivalent.  ☐ Other	Iniet-outlet structure: yes ☑ no ☐ comments Satisfactory
Pump and pump station:  No  Yes  describe and shown design.  if yes:	Pump & pump station: yes no comments Satisfactory
Gravity mains: 3" or larger I.D., minimum 6" fall per 100', 1500 lb. crush strength or equivalent.   Other	
Distribution box:  Precast concrete with <u>∂⁰-/⁰</u> ports.  ☐ Other	Distribution box: yes ✓ no ☐ comments Satisfactory
Header lines:  Material: 4" I.D. 1500 lb. crush strength plastic or equivalent from distribution box to 2' into absorption trench.  Slope 2" minimum.  Other	Header lines: yes ☐ no ☐ comments Satisfactory
Percolation lines: Gravity 4" plastic 1000 lb. per foot bearing load or equivalent, slope 2" 4" (min. max.) per 100'.  Other	Percolation lines: yes 🗹 no 🗌 comments Satisfactory
Absorption trenches: 720  Square ft. required : depth from ground surface to bottom of trench   18"; aggregate size \( \int \text{10 ft} \) \( \text{Trench bottom slope} \) \( \text{2-4"} \) \( \text{2e} \) \( \text{10 ft} \) \( \text{3e}	Absorption trenches: yes ☑ no ☐ comments Satisfactory
center to center spacing ; trench width 24"  Depth of aggregate 13";  Trench length 69; Number of trenches 4	Date 6.7.88 Inspected and approved by:
ADD PITS AS PU Pg 2	Sayliyarian U

Health	Depar	tment	
Identifi	cation	Numbe	9

157-88-104

# Schematic drawing of sewage disposal system and topographic features.

PAGE V OF V

Show the lot lines of the building lot and building site, sketch of property showing any topographic features which may impact on the design of the system, all existing and/or proposed structures including sewage disposal systems and wells within 100 feet of sewage disposal system and reserve area. The schematic drawing of the sewage disposal system shall show sewer lines, pretreatment unit, pump station, conveyance system, and subsurface soil absorption system, reserve area, etc. When a nonpublic drinking water supply is to be located on the same lot show all sources of pollution within 100 feet.

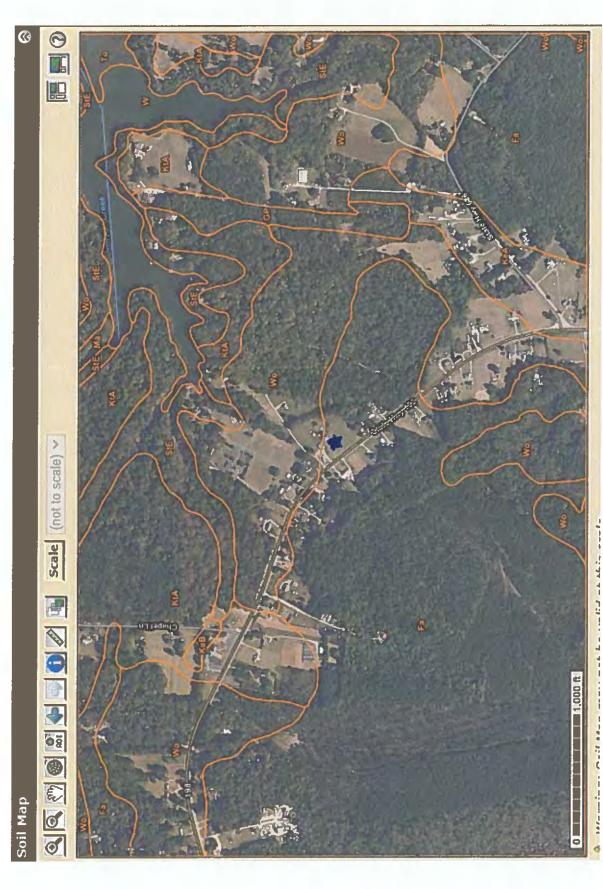
☐ The information required above has been drawn on the attached copy of the sketch submitted with the application Attach additional sheets as necessary to illustrate the design. report soil 750 GAL S.T. Regunel 900 GAL ST RECOMMO INSTAN 4-60' lines 18" Deep 9' centus on conton 3' 60" Deep 3 PIT WIDE £101 AT END OF 160±1 RT 128 E > The sewage disposal system is to be constructed as specified by the permit or attached plans and specifications [].

This sewage disposal system construction permit is null and void if (a) conditions are changed from those shown on the application (b) conditions are changed from those shown on the construction permit.

No part of any installation shall be covered or used until inspected, corrections made if necessary, and approved, by the local health department or unless expressly authorized by the local health dept. Any part of any installation which has been covered prior to approval shall be uncovered, if necessary, upon the direction of the Department.

ered, it necessary, upon the direction			
Date: 3 · 2   · 88	_issued by: _	William Meagher Sanitarian	This Construction
Date: 4-6-88	_Reviewed by:		Permit Valid until 9 · 21 · 1992
If FHA or VA financing	4		
Reviewed by Date		Date	
C.H.S. 202B Revised 6/84		Supervisory Sanitarian	Regional Sanitarian

ODICINIAL



FALLSINGTON FINE SANDY LOAM

# Soil Map—Mathews County, Virginia (5-8-A)

# MAP LEGEND

OI) Spoil Area	Area of Interest (AOI)	Very Stooy S	Soil Map Unit Polygons	p Unit Lines	p Unit Points	stures Special Line	Water Features
Area of Interest (AOI)	Area of intere		Soil Map Unit	Soil Map Unit Lines	Soil Map Unit Points	Special Point Features	Blower
Area of In		Soils		}	***	Special	400

yny Spot

	Wet Spot	Other	Concin Line E
A	£>0	<	1
SUC			

Special Line Features	r Features	Streams and Canals
*	Water	

40	reams and Cana
Water Features	Str
-	

tation	Rails	Interstate Highways	US Routes	Major Doade
Transportation	Ī	}	}	2000

Closed Depression

Borrow Pit

Clay Spot



**Gravelly Spot** 

Gravel Pit



Marsh or swamp

Lava Flow

Landfill

Mine or Quarry

Miscellaneous Water

Perennial Water

Rock Outcrop

# Please rely on the bar scale on each map sheet for map

measurements.

Source of Map: Natural Resources Conservation Service Web Soil Survey URL:

Coordinate System: Web Mercator (EPSG:3857)

Maps from the Web Soil Survey are based on the Web Mercator distance and area. A projection that preserves area, such as the projection, which preserves direction and shape but distorts Albers equal-area conic projection, should be used if more accurate calculations of distance or area are required. This product is generated from the USDA-NRCS certified data as of the version date(s) listed below.

Survey Area Data: Version 13, Sep 14, 2021 Soil Survey Area: Mathews County, Virginia

Soil map units are labeled (as space allows) for map scales 1:50,000 or larger. Date(s) aerial images were photographed: Oct 11, 2019—Oct 15, 2019

The orthophoto or other base map on which the soil lines were compiled and digitized probably differs from the background imagery displayed on these maps. As a result, some minor shifting of map unit boundaries may be evident.

Severely Eroded Spot

Slide or Slip

Sinkhole

Sodic Spot

Sandy Spot

Saline Spot

MAP INFORMATION

The soil surveys that comprise your AOI were mapped at

Warning: Soil Map may not be valid at this scale.

contrasting soils that could have been shown at a more detailed misunderstanding of the detail of mapping and accuracy of soil Enlargement of maps beyond the scale of mapping can cause line placement. The maps do not show the small areas of scale.

# **Map Unit Legend**

Map Unit Symbol	Map Unit Name	Acres in AOI	Percent of AOI
Fa	Fallsington fine sandy loam	15.4	53.0%
Wo	Woodstown fine sandy loam	13.7	47.0%
Totals for Area of Interest		29.1	100.0%

# Report - Map Unit Description

(3)

# Mathews County, Virginia

Wo—Woodstown fine sandy loam

# **Map Unit Setting**

National map unit symbol: 40bv

Elevation: 10 to 120 feet

Mean annual precipitation: 40 to 48 inches Mean annual air temperature: 50 to 57 degrees F

Frost-free period: 180 to 215 days

Farmland classification: All areas are prime farmland

### **Map Unit Composition**

Woodstown and similar soils: 85 percent

Estimates are based on observations, descriptions, and transects of the mapunit.

# **Description of Woodstown**

# Setting

Landform: Marine terraces

Landform position (three-dimensional): Tread

Down-slope shape: Convex Across-slope shape: Convex

Parent material: Loamy marine deposits

# Typical profile

H1 - 0 to 9 inches: fine sandy loam H2 - 9 to 35 inches: sandy clay loam H3 - 35 to 60 inches: loamy fine sand

# Properties and qualities

Slope: 0 to 2 percent

Depth to restrictive feature: More than 80 inches

Drainage class: Moderately well drained

Runoff class: Low

Capacity of the most limiting layer to transmit water (Ksat):

Moderately high to high (0.20 to 1.98 in/hr) Depth to water table: About 18 to 30 inches

Frequency of flooding: None Frequency of ponding: None

Available water supply, 0 to 60 inches: Moderate (about 7.6 inches)

# Interpretive groups

Land capability classification (irrigated): None specified

Land capability classification (nonirrigated): 2vi Hydrologic Soil Group: C

Hydric soil rating: No

# Mathews County, Virginia

# Fa-Fallsington fine sandy loam

# **Map Unit Setting**

National map unit symbol: 40bb

Elevation: 0 to 200 feet

Mean annual precipitation: 40 to 48 inches Mean annual air temperature: 50 to 57 degrees F

Frost-free period: 180 to 215 days

Farmland classification: Prime farmland if drained

# **Map Unit Composition**

Fallsington and similar soils: 85 percent

Minor components: 8 percent

Estimates are based on observations, descriptions, and transects of the mapunit.

# **Description of Fallsington**

## Setting

Landform: Marine terraces

Landform position (three-dimensional): Tread

Down-slope shape: Convex Across-slope shape: Convex

Parent material: Loamy marine deposits

# Typical profile

H1 - 0 to 8 inches: fine sandy loam H2 - 8 to 37 inches: sandy clay loam

H3 - 37 to 93 inches: loamy fine sand

# **Properties and qualities**

Slope: 0 to 2 percent

Depth to restrictive feature: More than 80 inches

Drainage class: Poorly drained

Runoff class: Low

Capacity of the most limiting layer to transmit water (Ksat):

Moderately high to high (0.20 to 1.98 in/hr)

Depth to water table: About 0 to 12 inches

Frequency of flooding: None

Frequency of ponding: None

Available water supply, 0 to 60 inches: High (about 9.3 inches)

# Interpretive groups

Land capability classification (irrigated): None specified

Land capability classification (nonirrigated): 3w

Hydrologic Soil Group: B/D

Hydric soil rating: Yes

# **Minor Components**

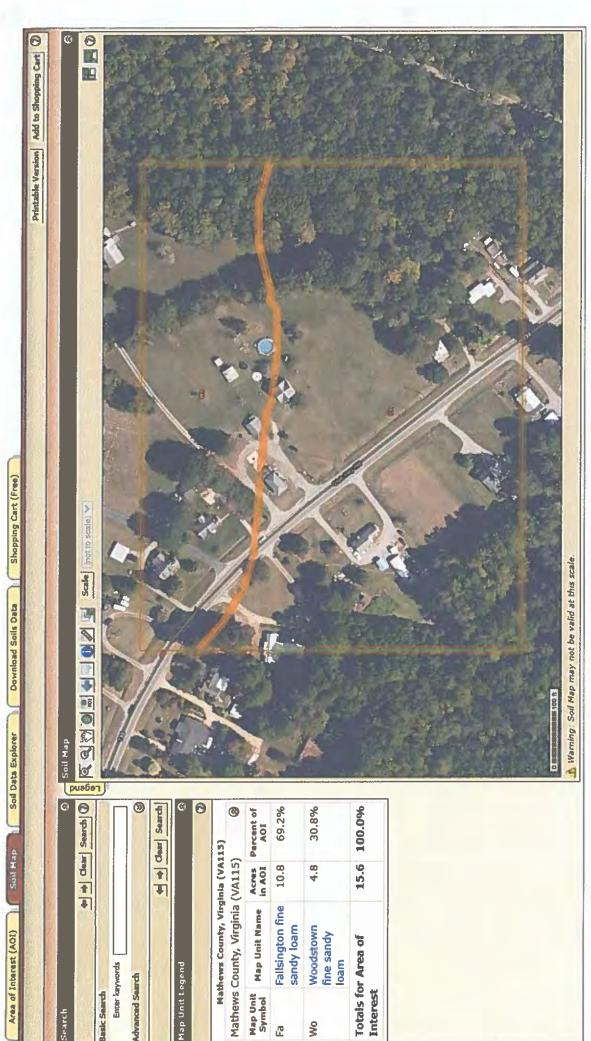
# Elkton

Percent of map unit: 8 percent

Landform: Marine terraces

Landform position (three-dimensional): Tread

Down-slope shape: Convex Across-slope shape: Convex Hydric soil rating: Yes



FOIA | Accessibility Statement | Privacy Policy | Non-Discrimination Statement | Information Quality | USA.gov | White House